

## Niagara Nature News

An Environmental Publication by Niagara County Soil & Water Conservation District WINTER 2017- ENEWS

Niagara County Soil & Water Conservation District 4487 Lake Avenue Lockport, New York 14094 Phone: (716) 434-4949 Ext. 4 Fax: (855) 347-7122 www.niagaraswcd.com

# **EPA Superfund Program Reveals Proposed Plan for Operable Unit 2 in Eighteenmile Creek**

The U.S. Environmental Protection Agency (EPA) revealed their proposed plan to the public on September 7, 2016. When the EPA started planning for remediation they divided work into three different Operable Units (or phases). OU I included demolition and removal of the former Flintkote building, buyout of the properties located on Water Street and demolition of the houses. OU 2 is the remediation of the soils and creek channel from the Erie Canal to Harwood Street in Lockport, NY. OU 3 will be the remediation of the Eighteenmile Creek channel from Harwood Street to where the creek meets Lake Ontario.

Prior to the OU 2 proposed plan being revealed the EPA completed various background investigations of the site including a Human Health Risk Assessment, Baseline Ecological Risk Assessment and a Feasibility Study. When selecting preferred alternatives, the EPA evaluated each parcel of the creek corridor and creek channel individually. Part of the OU I Record of Decision specified that the Water Street property soils will be addressed with the creek corridor to prevent re-contamination of the properties. When choosing a preferred alternative, many factors are taken into consideration including; cost, annual operation and maintenance, reduction in human/ecological risk, construction time, as well as other factors that are described in the proposed plan.

In general, the EPA chose complete excavation in the creek channel (including the Water Street Properties), Former White Transportation Company, Former United Paperboard Company and Upson Park. A combination of excavation and capping was chosen for the Former Flintkote Property. The Former Flintkote Property preferred alternative was selected due to the excavation difficulties from the steep slope along Mill Street as well as the need for additional work to remove sediment from difficult areas on the property.

A Record of Decision will be issued in the near future addressing many public comments on the preferred alternative. After the Record of Decision is completed the EPA estimates a I-3 year remedial design phase before field work can begin. If anyone would like to view the proposed plan, the district has a printed copy in their office as well as on their website eighteenmilerap.com/news.

Below: Jackie Kondrk (US EPA Project Manager) presents their proposed plan and addresses many concerns regarding the plan in the City of Lockport.





Niagara County Soil & Water Conservation District & Eighteenmile Creek, Great Lakes Area of Concern are now on Facebook!

#### **District Directors**

David C. Wilson Chairman

James Bittner
Vice Chairman

Gerald Farnham
Treasurer

Mary Gumaer

Member

Scott White Member

David Godfrey Legislator

William Collins

Legislator

#### **District Staff**

#### Mark J. Seider, P.E.

District Engineer mark.seider@ny.nacdnet.net

#### Darcy Rae Tone

District Secretary/Education Program Administrator darcy.tone@ny.nacdnet.net

#### Michael J. Clifford

Natural Resource Technician michael.clifford@ny.usda.gov

#### Scott M. Collins

Remedial Action Plan Coordinator scott.collins@ny.nacdnet.net

#### USDA NRCS

#### Charles Kesterson

Resource Conservationist charles.kesterson@ny.usda.gov

Inside this issue:	Page
GM GREEN Students	2
Eighteenmile Creek Report Card	3
Seedling Order Form	5
Fish & Carp Order Form	7
Ag Assessment Info	8
Seedling Descriptions	9
Ag Energy Audits	13



Check out our spring fish program on page 7! We are offering larger fish & grass carp to help ensure their survival in your pond! We also added three new species of fish to our program, Rainbow Trout, Brook Trout and Bluegills.



#### FYI...

The District has a No-Till drill available for your next conservation seeding project.

\$50 delivery charge and \$15/acre rental fee

We provide drill delivery and cleaning. Customer provides own seed.



Don't forget to pre-order your trees and shrubs early before they sell out! Our order form is located on pages 5 and 6, with the tree and shrub descriptions on page 9 and 10.

Extra order forms are available in our office or on our website.

www.niagaraswcd.com



## Local Students Test Creeks within Niagara County through GM GREEN Program

Every Fall, local students from Lockport High School, Newfane High School and Niagara Orleans Career and Technical Center complete water quality sampling through General Motors Global Rivers Environmental Education Network (GM GREEN). Through this program students are given the opportunity to complete water chemistry testing that includes measuring dissolved oxygen, nitrates, total suspended solids, total Nitrogen and benthic macroinvertebrate sampling. Some of the creeks investigated include Gulf Creek (Lockport, NY), Eighteenmile Creek (Newfane, NY) and Twelvemile Creek (Wilson, NY).

After gathering this knowledge the students will complete watershed improvement projects that will address issues observed from their Fall sampling event. Funding for GM GREEN is sponsored by our local GM Lockport Components Holdings Plant. If you know of a science class interested in joining the GM GREEN team, please notify



Scott Collins in our office and he will be happy to discuss the program.

## Oh, The Places We've Been...

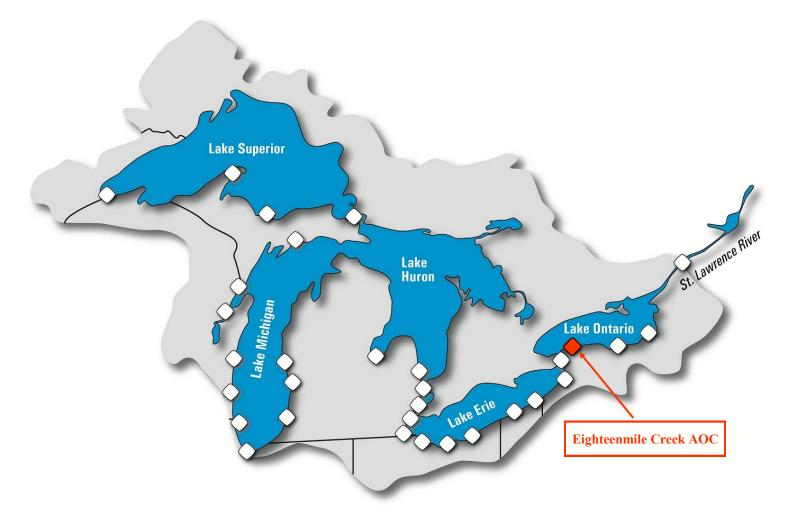
This year, the District has been very active at many local functions. Information booths were set up at the Niagara County Fair, GM Buy America Day, NYPA Wildlife Festival, Pendleton Faire, and the Eighteenmile Creek Superfund Site Operable Unit-2 Proposed Plan Public Meeting. You could say we've had quite an "eventful" year!





The Niagara County Soil & Water Conservation District is a local government subdivision under New York State law. The District was established as a public benefit by the County of Niagara in 1954. Your support of our programs aid in the District's conservation efforts to protect natural resources and water quality for our residents. In these wavering economic times, we thank you for your continued assistance in fulfilling our goals.

## **EIGHTEENMILE CREEK AREA OF CONCERN -**



2016 REPORT CARD









# A COMPILATION OF SUCCESSES, IMPROVEMENTS & CURRENT CONDITIONS









DEPORT CARR							
REPORT CARD  The Eighteenmile Creek Area of Concern		CATEGORIES	GRADE	SUCCESSES & IMPROVEMENTS	CURRENT CONDITIONS	TREND	STEPS NEEDED FOR PROBLEM RESOLUTION
(AOC) Report Card was created by the Eighteenmile Creek Remedial Advisory Committee (RAC). The purpose of this Report Card is to give a brief overview of the health, improvements and current conditions of Eighteenmile Creek during 2015. The Eighteenmile Creek Watershed includes – the main branch of	WATER QUALITY	Overall Water Quality	C	<ul> <li>Agricultural Environmental Management Program has been deployed to document and prioritize water quality impairments.</li> <li>The City of Lockport has repaired a failing sewage interceptor line which has been spilling sewage into Gulf Creek for an undetermined amount of time.</li> </ul>	<ul> <li>The impact AOC is a Class B/C stream indicating that the primary use is contact recreation and fishing.</li> <li>NYSDEC monitors water quality through the Rotating Intensive Basin Study (RIBS) program and State Pollutant Discharge Elimination System (SPDES) program.</li> <li>Some pollutants (PCBs, heavy metals) are suspended in the water column and exceed water quality standards.</li> </ul>	$\Rightarrow$	<ul> <li>A citizen water quality campaign should be deployed within the watershed.</li> <li>Contaminated sediments within the watershed must be remediated.</li> <li>Failures to waste water systems in Lockport and Newfane must be identified and addressed.</li> <li>Unknown sources of agricultural runoff must be identified.</li> </ul>
Eighteenmile Creek, Gulf Creek Tributary, East Branch of Eighteenmile Creek (Red Creek), and augmented flow from the NYS Erie Barge Canal.	TITY	Quality of Storm Water	C	• The City of Lockport has been doing repairs and closing up combined sewer overflows (CSOs) that have been dumping into Eighteenmile Creek and the Barge Canal.	<ul> <li>3 Combined Sewer Overflows still have the potential to discharge into Eighteenmile Creek and the Barge Canal.</li> <li>During storm events, degraded water quality negatively impacts Olcott Beach along Lake Ontario, causing beach closures.</li> </ul>	<b>*</b>	<ul> <li>Remaining Combined Sewer Overflows must be eliminated.</li> <li>Continue to work with various partners to determine the sources which negatively impact Olcott Beach and Lake Ontario.</li> </ul>
Scientific data and research that was referenced during the development of this Report Card can be found at the Area of Concern website:  WWW.EIGHTEENMILERAP.COM	CONT	Spills, Discharges & Leaching of Contaminants	C	<ul> <li>Regulatory programs and monitoring by NYSDEC help reduce inputs to the creek.</li> <li>14 of 20 inactive hazardous waste sites have been sealed or remediated.</li> </ul>	• 5 Inactive Hazardous Waste Sites in the watershed still have the potential to negatively impact the AOC.	<b>*</b>	<ul> <li>Continue to assist farms in the watershed via the NYS Agricultural Environmental Management (AEM) program.</li> <li>Continue to remediate Inactive Hazardous Waste Sites and other sources of contamination.</li> </ul>
This Report Card offers six "indicators" related to the management of the creek's overall health. They are: 1) Water Quality; 2) Contamination; 3) Fish & Wildlife; 4) Public Access & Recreation; 5) Remedial Action Plan; and 6) Environmental Education & Public Involvement.	CONTAMINATION	Contaminated Sediment	D	<ul> <li>EPA has revealed the proposed plan for OU2, implementation is expected to occur in 1-3 years based on the remedial design and funding.</li> <li>EPA has started their investigation of OU3 and will address any data gaps that are present.</li> </ul>	<ul> <li>Sediments in the AOC exceed NYS standards for a variety of contaminants, including PCBs, pesticides, lead, etc.</li> <li>Contaminated sediments within the watershed continue to influence the overall health of the AOC.</li> <li>A number of historic power generation structures and oxbow lakes present in the creek act as "sinks" for contaminated sediment to accumulate.</li> </ul>		<ul> <li>Utilize Federal Superfund program to address the current sediment contamination source in Lockport.</li> <li>Remediate all upstream sources of contamination, including the Eighteenmile Creek Corridor Site and Old Upper Mountain Road Site.</li> <li>Continue to identify new funding sources for post remediation monitoring within the AOC.</li> </ul>
Each indicator has been further divided into several "sub-categories" to assess how specific concerns are being addressed. Each sub-category has been assigned a <b>letter grade</b> based upon past successes, current health conditions, and	FISH & WJ	Contaminant Levels in Fish & Wildlife	D	<ul> <li>Fish tissue results obtained through a study in 2012 are the first data set collected for a portion of Eighteenmile Creek upstream of Newfane Dam, the results indicate impacts to fish.</li> <li>Funding for a mink study has been secured from the EPA.</li> </ul>	<ul> <li>Fish consumption advisories of "Eat no fish" exist for the entire creek, including below Burt Dam, the AOC.</li> <li>Beneficial uses affected by elevated levels of PCBs in fish continue to be impaired at Eighteenmile Creek.</li> </ul>	<b> </b>	<ul> <li>Remediate upstream sources and contaminated sediments.</li> <li>Continued fish monitoring to throughout the remediation process to verify effectiveness and trends.</li> </ul>
trends over the past few years. The last column identifies action steps or immediate concerns to be addressed in order to meet restoration targets for the Area of Concern. This Report Card will be updated annually.	WILDLIFE	Fish & Wildlife Diversity & Populations	В	• A second benthic macroinvertebrate study has proven that Eighteenmile Creek is comparable to Oak Orchard Creek. Both creeks indicated their communities were slightly or moderately impacted.	<ul> <li>Large concentrations of Coho and Chinook salmon and brown trout migrate from Lake Ontario each fall. The area also supports the natural reproduction of bass, northern pike and black crappie.</li> <li>Resident mammal populations are likely impaired due to contamination from their diet of fish.</li> </ul>	1	<ul> <li>Continue to support Olcott Pen Rearing Project.</li> <li>NYSDEC should continue its fish stocking program.</li> <li>Contaminated sediments affecting fish &amp; wildlife require special attention.</li> <li>A mink contaminant study planned to take place in the future</li> </ul>
BENEFICIAL USE IMPAIRMENTS	PUBLIC A & RECREA	Public Access to the Creek & Adjacent Areas	A	<ul> <li>Access to Eighteenmile Creek via Fisherman's Park continues to be maintained by the Town of Newfane.</li> </ul>	<ul> <li>The AOC is accessible for anglers and general recreation activities from Fisherman's Park and Olcott Harbor.</li> <li>A majority of the creek is secluded by a steep ravine.</li> </ul>	$\iff$	Investigate options for public access improvements to the creek in the City and Town of Lockport, NY.
<ol> <li>Fish &amp; Wildlife Consumption - Impaired         Delisting Targets → Identified</li> <li>Degradation of Benthos- Impaired         Delisting Targets → Identified</li> </ol>	& EATION	Aesthetics of the Creek & Adjacent Riparian Areas	В	• A new Town of Newfane Marina Director has been active in keeping the AOC clean of trash and a new fishing line recycling program has been implemented.	<ul> <li>The Eighteenmile Creek AOC Corridor is pristine to the naked eye, displaying no visual Beneficial Use Impairments.</li> <li>Some abandoned industrial sites are adjacent to the creek area.</li> </ul>		<ul> <li>Continue with annual AOC "Clean-Sweep" events.</li> <li>Educate recreational users and encourage them to "Pitch-In" and promote a healthy creek ecosystem.</li> </ul>
<ul> <li>3) Dredging Restrictions -Impaired         Delisting Targets → Identified</li> <li>4) Animal Reproductive Issues - Impaired         Delisting Targets → Identified</li> </ul>	REMEDIAL ACTION PLAN	RAP Management	В	• In 2016 NCSWCD began the final year of a 5 year grant which includes: continued coordination of all RAP initiatives, development of new projects, and education & outreach activities.	<ul> <li>New York AOCs have begun to collaborate as a group to identify common challenges and goals to AOC recovery and continue RAP Coordination through 2020.</li> <li>Eighteenmile Creek is a long term Area of Concern due to it's complexity. Timeline is dependent on the Superfund Program.</li> </ul>	<b>*</b>	<ul> <li>Regular Status Reports and updates should continue to be completed.</li> <li>Focus on monitoring needs and protocols to effectively assess progress post remediation.</li> <li>Continue oversight of all AOC activities and projects.</li> </ul>
5) Fish & Wildlife Populations - <b>Impaired</b> Delisting targets → <i>Identified</i>	ACTION N	RAC Management	В	• The RAC continues to address various aspects of the Remedial Action Plan and has provided input on Federal and State Superfund designation for the creek.	<ul> <li>The RAC is comprised of a diverse group of original members and representatives from newer interests.</li> <li>The RAC meets to discuss various aspects of the RAP and to explore new opportunities to de-list the AOC.</li> </ul>	$\Rightarrow$	<ul> <li>Focus on monitoring needs and protocols to effectively assess progress post remediation.</li> <li>Assess the language of the BUI's- Are they achievable?</li> <li>Utilize the updated Stage 2 RAP as a plan for the future.</li> </ul>
TRENDS GRADING  Conditions Improving A Excellent B Good Condition Hardward Conditions	ENVIRONMENTAI EDUCATION	Public Awareness	A	<ul> <li>The Flintkote demolition has brought the creek to the forefront of public media.</li> <li>A number of student classes and trips visit the AOC to learn about critical AOC issues.</li> </ul>	<ul> <li>Despite a fish consumption advisory, the AOC is visited by 13,000+ anglers annually.</li> <li>Every year the AOC is utilized as an "outside classroom" for elementary, secondary and college level classes.</li> </ul>		Continue to engage the public utilizing educational tools like the annual report card, various education events, internet mapping database, AOC website, newsletters, Facebook, and press releases.
Conditions Unchanged C Fair D Poor F Failure	MENTAL	Watershed Stewardship	В	• 198 students from Newfane High School, Niagara Orleans BOCES, and Lockport High School took part in the GM GREEN Program.	<ul> <li>There is an increasing but still limited amount of participation from the public related to the AOC.</li> <li>Superfund activity has increased public participation/awareness.</li> </ul>		<ul> <li>Partner with sportsmen to promote AOC stewardship.</li> <li>Continue with annual AOC "Clean-Sweep", GM GREEN Program, and education events to keep youth active.</li> </ul>

#### WHAT IS THE EIGHTEENMILE CREEK AREA OF CONCERN (AOC)?

Local, state and federal officials identified a section of Eighteenmile Creek as one of 42 "Areas of Concern" (AOC) in the Great Lakes Basin. Eighteenmile Creek received this designation because of poor water quality and contaminated sediments present throughout the watershed. Eighteenmile Creek's long history of use by major industries in the area, especially near the City of Lockport and Town of Newfane, has played a large role in the present condition of the creek.

#### WHAT IS THE EIGHTEENMILE CREEK REMEDIAL ACTION PLAN (RAP)?

A RAP is an integrated, whole ecosystem approach to remediating impaired water bodies. The RAP first identifies use impairments, their causes, and contaminant sources, using existing studies and data. Next, existing cleanup and regulatory programs which apply to the water body are identified. A coordinated cleanup strategy is then developed to eliminate the use impairments. The NYS Department of Environmental Conservation produced the Stage 1/2 RAP in 1997 in an effort to restore the integrity of the creek's ecosystem.


#### WHAT IS THE EIGHTEENMILE CREEK REMEDIAL ADVISORY COMMITTEE (RAC)?

The Eighteenmile Creek RAC is comprised of a group of local, state and federal stakeholders, representing industries, organizations and local communities with a vested interest in the health of Eighteenmile Creek. The RAC is responsible for implementing the RAP, monitoring restoration efforts, and assessing ongoing needs and conditions. After a brief hiatus, the RAC reconvened in 2005 and is currently making progress in moving the RAP forward.



#### FOR MORE INFORMATION

Contact:
Niagara County Soil & Water Conservation District
U.S.D.A. Service Center
4487 Lake Avenue
Lockport, NY 14094
Phone: (716) 434-4949 Ext. 4



## NIAGARA COUNTY SOIL AND WATER CONSERVATION DISTRICT 2017 SEEDLING ORDER FORM

EVERGREENS	Avg Height	25	50	100	Total #	Total
Species & Age (years)	in Bundle	For	For	For	Ordered	Cost
Cedar, Red (1)	5-10"	\$18.00	\$34.00	\$64.00		
Cedar, White (2)	8-15"	\$18.00	\$34.00	\$64.00		
Fir, Balsam (2)	6-12"	\$17.00	\$32.00	\$60.00		
Fir, Concolor (2)	9-12"	\$17.00	\$32.00	\$60.00		
Fir, Douglas(2)	10-18"	\$15.00	\$28.00	\$52.00		
Fir, Frasier (3)	8-12"	\$18.00	\$34.00	\$64.00		
Pine, Austrian (2)	7-10"	\$15.00	\$28.00	\$52.00		
Pine, Red (2)	7-10"	\$15.00	\$28.00	\$52.00		
Pine, Scotch (2)	10-16"	\$15.00	\$28.00	\$52.00		
Pine, White (3)	10-16"	\$16.00	\$30.00	\$56.00		
Spruce, Blue (2)	9-15"	\$16.00	\$30.00	\$56.00		
Spruce, Norway (2)	10-18"	\$16.00	\$30.00	\$56.00		·
Spruce, White (2)	10-18"	\$15.00	\$28.00	\$52.00		

EVERGREEN TRANSPLANTS	Avg Height	10		Total #	Total
Species & Age (years)	in Bundle	For		Ordered	Cost
Fir, Fraser (3+2=5yrs)	10-16"	\$19.00	These four items		
Pine, White (2+1=3yrs)	10-18"	\$18.00	are transplants-		
Spruce, Blue (2+2=4yrs)	12-18"	\$18.00	order in tens only		
Spruce, Norway (2+1=3yrs)	14-18"	\$16.00			

DECIDUOUS TREES	Avg Height	10	25	50	Total #	Total
Species & Age (years)	in Bundle	For	For	For	Ordered	Cost
Birch, Native (1)	12-18"	\$10.00	\$23.00	\$42.00		
Cherry, Black (1)	12-18"	\$11.00	\$25.00	\$47.00		
Crabapple, Sargent (1)	12-18"	\$12.00	\$28.00	\$52.00		
Filbert, American (1)	12-18"	\$12.00	\$28.00	\$52.00		
Maple, Red (1)	12-18"	\$11.00	\$25.00	\$47.00		
Maple, Sugar (1)	12-18"	\$12.00	\$28.00	\$52.00		
Oak, Red (1)	12-18"	\$11.00	\$25.00	\$47.00		
Oak, White (1)	12-18"	\$11.00	\$25.00	\$47.00		
Persimmon (1)	12-18"	\$11.00	\$25.00	\$47.00		
Sycamore (1)	12-18"	\$11.00	\$25.00	\$47.00		
Tuliptree (1)	12-18"	\$11.00	\$25.00	\$47.00		
Walnut, Black (1)	12-18"	\$10.00	\$23.00	\$42.00		

#### **SPECIAL OFFERS**

Chestnut, American (1)	6-10"	5 seedlings for \$14.00	
Apple, Starter Package	4-6'	5 trees for \$75.00	
Apple, Wildlife Package	4-6'	4 trees for \$39.00	

\*\*\*Clip & Save\*\*\*

\*\*\*Clip & Save\*\*\* \*\*\*Clip & Save\*\*\*

\*\*\*Clip & Save\*\*\*

## THIS WILL BE YOUR ONLY REMINDER UNLESS AN E-MAIL IS PROVIDED WITH YOUR ORDER!!

**PICK-UP INFORMATION** 

Tree Seedling Distribution: Friday, April 21, 2017 9:00am to 4:00pm

Saturday, April 22, 2017 9:00am to 12:00pm

Location: Merchant Building - Niagara County Fairgrounds - 4487 Lake Ave (Rt 78), Lockport

For Information Call #434-4949 Ext. 4

Extra Trees: Unsold seedlings will be available on a cash basis on the above pickup dates.

DECIDUOUS SHRUBS	Avg Height	10	25	50	Total #	Total
Species & Age (years)	in Bundle	For	For	For	Ordered	Cost
Bayberry, Northern (1)	12-18"	\$12.00	\$28.00	\$52.00		
Butterfly Bush (1)	8-15"	\$11.00	\$25.00	\$47.00		
Cranberry, American (1)	12-18"	\$11.00	\$25.00	\$47.00		
Dogwood, Redosier (1)	10-18"	\$10.00	\$23.00	\$42.00		
Elderberry (1)	10-18"	\$11.00	\$25.00	\$47.00		
Forsythia (1)	12-18"	\$11.00	\$25.00	\$47.00		
Lilac, Common (1)	10-18"	\$11.00	\$25.00	\$47.00		
Rose of Sharon (1)	12-18"	\$10.00	\$23.00	\$42.00		
Willow, Pussy (1)	12-18"	\$12.00	\$28.00	\$52.00		

			Total # Pacs	Total
CONSERVATION PACS		**Price**	Ordered	Cost
Edible Fruit	All pacs include 10 plants	\$33.00		
Perennial	-2 of each variety (see description)	\$17.00		

		Total #	Total
OTHER ITEMS	**Price**	Ordered	Cost
Pachysandra - Groundcover - 50 rooted cuttings	\$24.00		
Milkweed Seed - 150mg packet	\$4.00		
Countryside Wildflower Seed - 4oz bag (covers 2500 sq ft)	\$14.00		
Conservation Grasses - Deer Plot Mix Large 25lbs bag (covers 3/4 ac)	\$91.00		
- Deer Plot Mix Small 10lbs bag (covers 1/3 ac)	\$65.00		
- Tall Mix Large 25lbs bag (covers 1 ac)	\$55.00		
Fertilizer Tablets - 25 Count (20-10-5 pellets)	\$3.50		
Marking Flags - 100 Count (30" wire staff)	\$11.00		
Bat Roost - Bachelor	\$15.50		_
Bat Roost - Maternity	\$27.00		
Bluebird House	\$15.50		
Wood Duck Box	\$35.00		

Name:	Phone:				
Street:	City:		_ Zip:		
Email:		_ (to receive el	ectronic notice)		
All orders must be prepaid by cash or check payable to Niagara County SWCD. We do not accept debit/credit cards Mail to: 4487 Lake Ave, Lockport NY 14094 For additional information call #434-4949 Ext. 4	-	Ì	Order# (Office Use Only)		

\*\*NYS Sales Tax of 8% already included\*\*

\*\*\*LAST DAY TO ORDER IS FRIDAY, MARCH 10, 2017\*\*\*

If ordering after March 1, please call for availability first as stock may be sold out.

\*\*\*Clip & Save\*\*\*

\*\*\*Clip & Save\*\*\*

\*\*\*Clip & Save\*\*\*

\*\*\*Clip & Save\*\*\*

Total Order \$

#### MARK YOUR CALENDARS NOW!

#### NO OTHER NOTICE WILL BE SENT UNLESS AN EMAIL IS PROVIDED WITH YOUR ORDER!

IF E-MAIL IS PROVIDED, AN E-MAIL REMINDER WILL BE SENT ONE WEEK PRIOR TO THE PICK UP DATES.

Seedling orders are filled on a first come, first served basis. As we have no control over the weather or your choice of planting sites, times or techniques, the SWCD WILL NOT BE RESPONSIBLE for your trees and shrubs after they leave our distribution center. We cannot offer refunds or replacements. All trees and shrubs sold are to be used for effective conservation practices and will not be planted for ornamental purposes. Trees and shrubs sold will not be removed with roots attached for resale. This is in compliance with NYS Sale and Use Tax Regulations, 20 NYCRR, Section 529.2(c).

#### \*\*EVERGREENS\*\*

#### Cedar, Red (Juniperus virginiana)

This medium, slow growing native can reach 50' under adverse conditions in any soil type. Green needles turn rusty brown in winter. Its blue, waxy seed cones are beneficial food for birds, small mammals, and deer. Wood used for posts and archery bows. Aromatic heartwood used for closets and chests.

#### Cedar, White (Thuja occidentalis)

Pyramidal shape. Lacy, feathery, light green needles on flat branches. Grows to 60' in loamy, moist soils. Slow grower used for windbreaks, hedges, and wildlife food and cover. This native is also known as American Arborvitae.

#### Fir, Balsam (Abies balsamea)

A favored Christmas tree due to its aromatic fragrance. Has soft, 1" flat, deep green needles. Native tree with medium growth rate to 75' in cool, moist locations. Also excellent for wildlife food and shelter.

#### Fir, Concolor (Abies concolor)

Also known as "White Fir". Has silver trunk and dense, silver-blue needles with bluish band. Likes rich, loamy soils. Grows to 100'. Easy to care for native that makes a great ornamental specimen.

#### Fir, Douglas (Psudotsuga menziesii)

Very popular native fir used as Christmas trees, lumber, windbreaks and ornamentals. Grows to 100' in well-drained soils. Holds small, soft, green needles for a long time and shears well. Good resistance to disease.

#### Fir, Fraser (Abies fraseri)

Premier Christmas tree. Grows to 40'. Needs well-drained soils. Intolerant of hot, dry places. Horizontal branches of shiny 1" green needles and gray bark. Slow growing native with a wonderful fragrance.

#### Pine, Austrian (Pinus nigra)

Fastest growing pine. Grows to 60' in heavy clay to light sand soils. Has long, dark green 5" needles in bundles of two. Pollution and salt tolerant. Makes a good Christmas tree and a hardy windbreak.

#### Pine, Red (Pinus resinosa)

Long, soft, dark green needles. Grows to 75'. Very tolerant of sandy, dry exposed sites. Native tree valued for lumber and windbreaks. Excellent for reforestation. Very hardy.

#### Pine, Scotch (Pinus sylvestris)

Grows to 60' in wide range of soils, except poorly drained. Short blue-green needles grow in pairs. Bark becomes orange-brown with age. Well shaped, hardy pine with good needle retention. Great Christmas tree.

#### Pine, White (Pinus strobus)

Shade tolerant native, grows well in variety of soils, except wet, clay. Fast growth to 100'. Long, soft, green needles in bundles of five. Graceful, plume-like crown. Good for timber and x-mas trees. Sensitive to salt and windburn.

#### Spruce, Colorado Blue (Picea pungens)

Most popular of all spruces. Stiff, 1" needles range from dark green to silverblue, depending on soil conditions and age. Grows best on moist, rich soils and will not tolerate drier conditions. Prefers full sun. Slow starter, reaching 100' at maturity.

#### Spruce, Norway (Picea abies)

Fastest growing spruce. Has extremely attractive, strong, sweeping branches. Shiny 1" flat needles. Prefers well-drained, moist soils. Grows to 100'. Recommended for windbreaks and screens.

#### Spruce, White (Picea glauca)

Very hardy native, does well on variety of soils. Endures heat, drought, and crowding conditions. Grows to 60'. Dense, stiff, light green 1" needles. Good for windbreaks, pulpwood, and Christmas trees.

#### \*\*DECIDUOUS TREES\*\*

#### Birch, Native (Betula papyrifera)

Does well in cool, moist locations and can reach 80'. Oval green leaves turn bright yellow in fall and are a food source for butterflies. This native tree is also known as *Paper Birch* because its stunning snow-white bark peels off in paper-thin layers. And *Canoe Birch* since it was used by Native Americans to make canoes

#### Cherry, Black (Prunus serotina)

Fast growth to 60' in various soil types. White flower clusters in May produce edible black fruits. Native tree used for furniture, firewood, jam, wine, wildlife food source. Easily identified by its thick burnt "cornflake" bark and when a young twig is scratched it has an almond-like scent.

#### Crabapple, Sargent (Malus sargentii)

This dwarf, broad-growing tree reaches 6-10' tall, with the crown almost twice as wide. Pink buds open to sweet fragrant white flowers, followed by bright red fruit enjoyed by birds. Needs full sun and is adaptable to various soils. Orange yellow autumn foliage.

#### Filbert, American (Corylus americana)

Also known as *Hazelnut* this large, multi-stemmed native prefers rich, well-drained soils and is pH adaptable. Growing to 8-15' tall, it is shade tolerant. Its long slender 8" catkins produce an acorn-like nut in late September that is enjoyed by humans, small mammals, deer, ruffed grouse and other large birds.

#### Maple, Red (Acer rubrum)

Known for its bright red flowers in early spring. Green foliage turns a brilliant red-orange in fall. Grows fast to 100'. Tolerates wet and swampy to rocky soils. Native widely used for wetland plantings. Great for wildlife habitat.

#### Maple, Sugar (Acer saccharum)

The State Tree of New York, this outstanding native grows to heights of 100'. Does best on well-drained soils. Dark green leaves turn brilliant yellow to fiery orange-red in fall. Used for maple syrup, lumber, firewood, wildlife habitat, or as an ornamental.

#### Oak, Red (Quercus rubra)

Native that does well on sandy to rich, loamy soils. Grows fast to 90'. Lustrous canopy of green leaves turn reddish-brown in fall. Has small red flowers in Spring. Produces 1" acorns. Tolerates city conditions. Excellent for lumber and wildlife.

#### Oak, White (Quercus alba)

A popular native shade tree that grows to 60-80' tall and is about the same in width as it is tall. It has irregular branching and attractive flaky, light gray bark. Rounded, grayish-green 4-8" long leaves become purple-red in the fall. Prefers full sun and acidic soil. Its small 1" acorns are popular with wildlife.

#### Persimmon (Diospyros virginiana)

An Eastern US native that grows 30-60' tall and 35' wide, in moist, sandy soils and full sun to partial shade. Distinctive dark gray bark and rounded oval crown. White to greenish-yellow flowers in late spring. Ripe, soft orange fruits in fall, so sweet you can eat them straight off the tree, are used for syrups, jellies and pies. Leaves can be used for teas. Great for rain gardens. Tolerant of drought, clay soil and air pollution.

#### ${\bf Sycamore}\;({\it Platanus}\;occidentalis)$

This native tree is fast growing to 75'+ and has a massive trunk with coarse, mottled bark. It prefers moist soils and full sun. Deep red flowers in late March are followed by tan fuzzy-looking rounded fruit and yellow-brown autumn foliage. Good urban tree. Can be used on difficult sites.

#### ${\bf Tuliptree}\;(Liriodendron\;tulipifera)$

This native likes full sun, moist slighty acidic soil and grows to over 70' tall. Its massive trunk boasts attractive gray bark and unique tulip-shaped leaves that turn golden in autumn. Beautiful flowers that bloom May to June resemble yellow - green tulips with reddish - orange centers.

#### Walnut, Black (Juglans nigra)

Grows well in deep, moist soils to 100'. Has a broad oval crown and compound leaves of 15-25 dark green leaflets. At 4 to 6 years old, it will produce flavorful, oil-rich sweet nuts in September to October. A native whose lumber is valued for furniture, cabinets, flooring and gun stocks.

#### \*\*DECIDUOUS SHRUBS

#### Bayberry, Northern (Myrica pensylvanica)

Versatile, dense, round shrub that grows 5-10' tall in full sun to shade. Used for gardens, hedges or on a bank for soil erosion control. Very tolerant to wet soils, high winds and salt spray. Yellow-green flowers in spring and showy clusters of gray fruit. Leaves aromatic when crushed. Birds love the fruits.

#### Butterfly Bush (Buddleia davidii)

Multi-stemmed, with fragrant 4-10" flowers summer thru fall. Grows very quickly in all types of soil to 8'. Needs heavy pruning each spring to keep it under control. Attracts hummingbirds and butterflies.

#### Cranberry, American (Viburnum trilobum)

Fast growing to 8-12' this native prefers well-drained to moist soils. White flower clusters in May. Yellow to red fall color. Sour edible red fruits present summer thru winter are rich in vitamin C and enjoyed by humans and wildlife.

#### Dogwood, Redosier (Cornus sericea, syn. C stolonifera)

Dense, fast growing 7-9' native also known as "red twig" for its dark red bark. This native does well in damp soil conditions and is frequently used for bank erosion control. Hardy and attractive, it produces white flowers and berries, with purplish red fall color. Very showy in winter boasting brilliant red stems.

#### Elderberry (Sambucus canadensis)

Vigorous grower to 12' in any type soil. Multi-stemmed, with clusters of purpleblack fruits in late summer, used for jams and wine. A good native wetland plant. Great food source for wildlife.

#### Forsythia (Forsythia x intermedia)

This naturalized shrub, a hybrid of greenstem and weeping types, is an early Spring bloomer as its bright yellow flowers precede light green leaves. Plant in full sun to part shade in any well-drained soil. Allow enough room to grow upright 4-10' letting branches cascade gracefully to the ground. Or plant seedlings closer together for a hedge. Purplish Autumn coloring. Food source of pollinators and also the larvae of Lepidoptera (butterfly & moth) species, including Brown-tail and Gothic.

#### Lilac, Common (Syringa vulgaris)

Easy to grow, old-fashioned favorite. Masses of fragrant white to lavender flowers and bright green leaves in Spring. Will grow in well-drained soils to 15'. Makes beautiful natural screen spreading 6-10'.

#### Rose of Sharon (Hibiscus syriacus)

A member of the mallow family, this multi-stemmed, vase-shaped shrub grows 8-12' in various soil types and full to part sun. Has small green leaves and hibiscus type, bell shaped flowers favored by hummingbirds and butterflies.

#### Willow, Pussy (Salix discolor)

This native can grow 10-20' in full sun and wet, various soil types. Flowers are conspicuous because they bloom on bare stems and silky catkins open early in Spring. An important source of pollen and nectar for pollinators. Blue-green leaves a larval food and host plant for certain butterflies. Upright trunks provide cover and nesting sites for birds. Valuable addition to landscapes.

#### \*\*SPECIAL OFFERS\*\*

#### American Chestnut (Castanea dentata)

The American Chestnuts were once one of the most plentiful, versatile and valuable forest trees in the eastern United States, until a blight in the early 1900s virtually eliminated most natural stands. This 100' tall hardwood was an important component of forestland that covered millions of acres. Its' straight, beautiful wood was widely used for railroad ties, fence posts, construction lumber, and furniture. It was also very important for wildlife, providing a prolific amount of nuts for white-tailed deer, wild turkey, black bears, and others. American Chestnuts do best in full sun on porous soils of moderate depth and fertility, such as rocky hillsides and gravelly or sandy soils. For pollination, plant all seedlings less than 100 yards from each other where their roots will not be disturbed. Rapid growers, they will produce nuts within 7-10 years.

#### **Apple Trees**

All trees are 4-6' tall, 1/2" to 5/8" caliper, bare-root. Nursery supplier selects and packs for quality pollination assortment.

#### Starter Package:

Hardy, easy to grow varieties preferred for blight resistance and persistence. Wildlife Package:

Excess or misshapen trees not adequate for orchards, these are still suitable to enhance a backyard wildlife area and provide food for people, birds, deer, and other wildlife.

#### \*\*CONSERVATION PACS \*\*

#### Each pac contains 10 seedlings total - 2 of each variety

 $\textbf{Edible Pac:} \ Blackberry, Raspberry, Strawberry,\\$ 

Blueberry- Blue Crop & Jersey

Plant in sandy, well drained soil. Full sun. Use trellises for blackberry and raspberry. Water strawberry more frequently while fruit is forming (1-2"/wk). Space blueberry 4-6' apart, but both types in close proximity for pollination.

Perennial Pac: Daylily- Dream Baby & Frances Fay, Sedum- Autumn Joy, Iris- Blue King & Snow Queen Plant in full sun to partial shade.

#### \*\*OTHER ITEMS\*\*

#### Pachysandra (Pachysandra terminalis)

A carpeting plant with an interesting leaf pattern and inconspicuous white spike flowers. Grows 6-12" high in well-drained soil. Excellent for heavy shade.

#### Milkweed Seed

Monarch butterflies cannot survive without this host plant. Females only lay their eggs on native milkweed because their young caterpillars need it to grow and develop. Milkweed is disappearing from our landscapes. Planting it will not only help the Monarch, but the nectar is enjoyed by many other pollinators and hummingbirds as well. Plant in full sun to part shade, 1/2" deep in well-drained soils. Blooms sweet-scented light purplish 2-6' tall flowers in summer. Named for its milky white sap, it produces pod-like fruits that split to release new seed attached to fluffy, silky hairs that aid in wind dispersal. NOTE: Seeds need cold stratification. Place them in refrigeration for 30 days prior to planting. ALSO: DO NOT SPRAY THIS PLANT! Pesticide use is toxic to monarchs and their offspring.

#### Countryside Wildflower Seed

A 100% pure seed mix of balanced blends of annual and perennial native wild-flowers. Good for renovating old pastures, commercial sites and unused portions of lawn. Can be planted on moderate slopes to stabilize soil. Will grow in all soil types, even poor. The better the site, the better the outcome.

#### Deer Plot Mix

Mix of annuals and perennials that will attract and maintain deer. Includes several ryes, clovers, wheat, alfalfa, timothy, proso millet, birdsfoot trefoil, sainfoin, lathco flatpea, cicer milkvetch, and much more. Also good for birds and rabbits. Annuals provide growth the first year and act as nurse crop for perennials. Plant generously in open fields, along trails, or the edge of woods.

#### Tall Mix

Contains 20 short and tall varieties of annuals, including sorghums, millets, beans, and sunflowers. Grows 4 to 8 feet tall. Excellent for planting along fence lines, edges of woods, and strips in fields. Attracts pheasant, dove, quail, and turkey.

#### **Fertilizer Tablets**

A slow-release pellet 20-10-5 (nitrogen-phosphorous-potash) made specifically for 1-2 year old seedlings. Safe, easy to handle, convenient. Planting instructions included.

## PICKUP INFORMATION Mark your calendars now!!

If you cannot pick up your order on the scheduled dates, please make arrangements with someone to pick it up for you. We do not have the space to keep the order past the pickup dates.

Pickup Days: Friday, April 21, 2017 9:00am to 4:00pm Saturday, April 22, 2017 9:00am to 12:00pm Location: Merchant Building – Niagara County Fairgrounds 4487 Lake Ave (RT 31), Lockport

#### Extra Trees:

Unsold seedlings will be available on a cash and carry basis on the above pickup dates. We will not know until our prepaid orders are packed what the selection will be, so please come and browse!

## **Spring 2017 Pond Stocking**

Order Deadline: May 5, 2017

TENTATIVE Pickup Time: fourth week of May (We will call you the week before with time and date)

General Information: Stocking rates usually are 50-100 bass and a minimum of 1000 minnows/shiners per acre. NOTE\* Do not skimp on stocking minnows, as game fish cannot grow without an adequate supply of natural food. If your pond is relatively new, be sure there is vegetation for reproductive habitat and aquatic life for a food chain. Recommended time to establish a pond with minnows before stocking other game fish is one year. You MUST obtain a stocking permit from the DEC prior to pickup. Applications are available in our office or on our website, www.niagaraswcd.com.

Pickup Information: Pickup will be at the SWCD office located at the northeast end of the Coop. Extension Administrative Building on the County Fairgrounds, Route 78, Lockport. At the time of pickup, you will need to bring a container WITH A LID (an 18-gal plastic tote holds 25 fish) filled 1/2 full with pond water. These fish are highly perishable and must be transported as quickly as possible. The hatchery personnel will be available for only 1/2 hour for delivery so PLEASE BE PROMPT!

## **Spring 2017 Grass Carp Stocking**

Order Deadline: May 5, 2017

Pickup Date: Friday, May 26, 2017 - 10:00am SHARP

General Information: The average size of the carp will be between 12-14". Stock triploid grass carp in ponds which have been properly protected so they are unable to escape through inlets and outlets into other NYS waters. You MUST obtain a stocking permit from the NYS DEC <a href="mailto:before submitting your order">before submitting your order</a> because the issued permit tells you how many carp you are allowed to order. Permit applications are available in our office or on our website, www.niagaraswcd.com.

Pickup Information: Pickup will be at the SWCD office located at the northeast end of the Coop. Extension Administrative Building on the County Fairgrounds, Route 78, Lockport. At the time of pickup, your carp will come in an aerated plastic bag. You will need to bring a container (an 18-gal plastic tote holds 4 carp) to stabilize the bag for transportation home. Transferring the fish to your pond immediately is of utmost importance due to oxygen needs. Call us for more information on how Grass Carp can benefit pond weed control.

**Payment Information:** Submit payment by check or money order with the bottom portions of these forms, payable to Niagara County SWCD. Keep the top portions as your delivery reminders.

Spr	ing 2017 Pond	Stocking	
Type of Fish	Cost	# of Fish	\$ Amount
Perch 3" - 5"	10/\$35		
Bass 4" - 6"	10/\$50		
Catfish 4" - 6"	10/\$30		
Rainbow Trout 3" - 5"	10/\$25		
Brook Trout 4" - 6"	10/\$30		
Bluegill 3" - 5"	10/\$30		
Fathead Minnows 1" (approx 250 per lb.)	1lb/\$20		
Golden Shiners 2" (approx 70 per lb.)	1lb/\$24		
	Subt	otal	
	+ Del	ivery	\$4.00
	Total	Due	
(NYS	sales tax includ	ed as required)	
Name:			
Address:			
City:	State:	Zip:	
Daytime Phone:			
Mail	to Niagara Cou 4487 Lake A	•	

Lockport, New York 14094

Spring 2017 Grass Carp Stocking
Name:
Address:
City: State: Zip:
Daytime Phone:
Number of Carp:
X \$22.00 / fish + Delivery \$4.00
Total Due
(NYS sales tax is NOT required)
Mail payment WITH ALL 3 ORIGINAL
<b>COPIES</b> of your DEC Permit to:
Niagara County SWCD 4487 Lake Avenue Lockport, NY 14094

#### **FISH FACTS**

<u>Perch</u> - The true perch of New York State include some of the best tasting and most popular freshwater fishes. As a family, they are widely distributed, adaptable to a wide range of habitats, and fun to catch on rod and reel. In addition, the less known members of the perch family, the darters, are probably the most colorful freshwater fish in North America. True perch are spiny-rayed fish which have one or more sharp spines on their fins. While they are quite variable in appearance, they all are slender in body shape, have two dorsal (back) fins, and one anal fin. True perch can be separated into two groups: larger perches and smaller perches.

<u>Largemouth Bass</u> - Found throughout NYS, they are considered one of the state's most important sport fish. These members of the Sunfish Family (Centrarchidae) prefer weedy, rocky areas to provide both protection and food supply. Usually weighing 3-5 lbs, they can get over 10 lbs and 2 feet in length. They are carnivorous; which means they'll eat small fish, crayfish, frogs, snakes, and some small mammals and birds if given the opportunity.

<u>Channel Catfish</u> - Catfish are characterized by scaleless skin and barbels, better known as whiskers, about their mouth. Channel catfish have a deeply forked tail and dark spots. The spotting, however, diminishes with age. Consequently, older channel cats are frequently mistaken as blue catfish. But the anal fin on blue cats has a flat outer edge and channels have a rounded edge. They can grow to be 4ft long and weigh up to 58lbs.

<u>Rainbow Trout</u> - Rainbow trout are often very colorful fish. They have gray-blue to greenish backs and light colored sides with dark spots. Rainbows get their name from the pink or red band often present on their sides. During spawning, this band turns a deep red. Like other trout, adult rainbows tend to be more silvery when living in large lakes like the Great Lakes. Quite variable in size, mature rainbow trout may weigh one or two pounds in streams and more than 15 pounds in the Great Lakes.

**Brook Trout** - The brook or speckled trout is New York's official State fish. A native of the State, it is the smallest, and to many people, the most attractive trout occurring in the State. It has a dark olive green background with light wavy markings on the back, and tan or red spots on the sides. Its lower fins are striking, with bright white edging separated from the mostly red fin by a black line. Brook trout generally live in small to moderate-sized streams, lakes, and ponds, wherever cool clean water is available. Some brook trout typically weigh one to two pounds.

<u>Bluegill</u>—Bluegills are green to brown on their backs and upper sides shading into brown, orange, or pink with traces of vertical bars along their bottom sides. The breast is yellow to copper-orange, and the sides of their heads have metallic blue and green overtones. The large, square-shaped, blue-black gill flap and conspicuous dark blotch on the back of the soft-rayed portion of their dorsal fins distinguishes bluegills from their close relatives, the pumpkinseed. Bluegills average four to ten inches in length.

<u>Fathead Minnows</u> – Fathead minnows are small and seldom exceed 3 inches in length. They are sturdy, heavy-bodied fish with small mouths and a lateral line that stops under the dorsal fin. They are generally dull in color, with dark bodies and a slight brass tint on the sides. They prefer ponds and slow moving water in streams. Fatheads spawn every 21 days, attaching their eggs to the underside of hard surfaces in the water, such as rocks, boards and PVC pipe, in warm waters of 65-85 degrees from April to September.

<u>Golden Shiners</u> - The golden shiner can be found throughout most of the US. These fish can be found in large schools around submerged structures where they primarily feed on zooplankton. The golden shiner spawns several times throughout summer while the water temps are 68-81 degrees. Spawning can be aided with the use of structures such as sunken evergreens or stacked pallets. The abundant reproduction of this fish makes it an excellent choice for stocking where predatory species are present. These fish are larger than fathead minnows (up to 6 inches in length) and are preferred by large predators.

<u>Triploid Grass Carp</u> – The grass carp (Ctenopharyngodin idella) is one of the largest members of the minnow family, commonly reaching weights in excess of 25 lbs. They can live up to 10 years. Native to Asia, this carp lacks the barbells and spiny dorsal and anal fin rays characteristic of its North American relatives, bearing a closer resemblance to a large creek chub. It is called "triploid" since it has been bred to retain an extra chromosome, rendering it sterile. Grass carp feed strictly by grazing on aquatic vegetation and are effectively used as aquatic plant control agents in over 50 countries.

#### **Agricultural Assessment Reminder**

Are you a farmer, or a rural resident that rents to a farmer? Did you know that if you fit the criteria, it's possible to reduce your property taxes?

FIRST, speak with your Town Assessor about applying for an Agricultural Value Assessment. The Assessor can let you know if you are eligible and give you the necessary paperwork. Part of the required paperwork asks for a Soil Group Worksheet Form RA-100 for each parcel. Our office assists in the completion of this form. The fee is \$25 per parcel.

For the District to complete this, please bring the following information from your Assessor: Copy of your most current tax map showing your property boundaries and total acreage; Your SBL/Tax ID # AND know if your parcel is already in an agricultural district or if you'll be listed as "individual commitment".

Remember that your Assessor needs this completed by March 1st, so please get your request to us at least ONE WEEK in advance to be sure it is completed in time. Thank you for helping to make this process easier for all.

#### **Changing Faces at the District**

As of January 5th, 2016 Scott Collins became the new RAP Coordinator for the District. Scott is a Lockport native who graduated May 2013 from Paul Smith's College with a BS Degree in Fisheries and Wildlife Science (Wildlife Concentration). Prior to working for the District, Scott worked for the Necedah National Wildlife Refuge (Necedah, WI) and New York State Department of Agriculture and Markets Plum Pox Virus Eradication Program (Newfane, NY). In his spare time he enjoys hiking, fishing and other outdoor activities.

Welcome to the team Scott!



## Niagara County Receives Funding Under the Agricultural Nonpoint Source Abatement and Control Program- Round 22

The Niagara County Soil and Water Conservation District has been approved for funding from the Environmental Protection Fund Agricultural Nonpoint Source Abatement and Control Program. Funds have been requested to implement Cover Crops on 3 farms comprising 293 acres in the Eighteenmile Creek Watershed. This project will address a potential source of pollution consisting of nutrient and sediment laden runoff from agricultural fields.

By implementing this project, less sediment will be entering the creek. When this cover crop BMP is completed, the water quality in Eighteenmile Creek will improve. There are also other natural resource and economic benefits of cover cropping. Nutrient retention by the plants will reduce their loss by surface water runoff and will be returned back to the soil when the cover crop is terminated before planting. These recycled nutrients will mean less amendments need to be added to the fields when planting future crops and will result in an economic savings to the producers. Organic matter in the fields will be increased which should enhance the crop yield and soil tilth. Overall soil health will be improved over the three years of cover cropping. If you have any questions on Soil Health or the District's Agricultural Environmental Management (AEM) Program, contact Mike Clifford at (716)434-4949 x 4.



The USDA Service Center would like to wish all of our customers Happy Holidays!

### **Agriculture Energy Audit Program**

New York State Energy Research and Development Authority (NYSERDA) launched the Agriculture energy Audit Program in March 2016. The program offers farms and on-farm producers no-cost energy audits that provide recommendations for energy efficiency measures. Energy audits are important tools to help farmers make the best decisions for their operations and to help them become economically and environmentally sustainable.

In addition to providing energy audits, the program also provides assistance identifying and obtaining funding for implementation of the measures identified through the energy audit. NYSERDA's program implementer, EnSave, will offer guidance to determine the appropriate measure to install and programs available to assist with the implementation of those measures.

Funding for audits is available on a first-come, first served basis. Call 800-732-1399 or email aeep@nyserda.ny.gov to discuss program options and obtain an application.



#### ALLEGHANY FARM SERVICES LLC

Alleghanyfs.com



7342 Alleghany Rd Basom New York 14013

Drew: 716-560-1979 Chad: 716-560-0470 Office: 585-762-4411

drew@alleghanyfs.com chad@alleghanyfs.com Drainage Contractors Plow - Trencher GPS Controlled GPS Mapping - Tile & Topo Excavation- Hedgerow Removal Manure Storage Installers GPS Site Preparation

Non-Discrimination Statement

"The U.S. Department of Agriculture (USDA) prohibits discrimination in all its programs and activities on the basis of race, color, national origin, age, disability, and where applicable, sex, marital status, familial status, parental status, religion, sexual orientation, genetic information, political beliefs, reprisal, or because all or part of an individual's income is derived from any public assistance program. (Not all prohibited bases apply to all programs.) Persons with disabilities who require alternative means for communication of program information (Braille, large print, audiotape, etc.) should contact USDA's TARGET Center at (202) 720-2600 (voice and TDD). To file a complaint of discrimination write to USDA, Director, Office of Civil Rights, 1400 Independence Avenue, S.W., Washington, D.C.

#### ADDRESS SERVICE REQUESTED

Niagara County Soil & Water **Conservation District** 4487 Lake Avenue Lockport, New York 14094 Phone: (716) 434-4949 Ext. 4 Fax: (855) 347-7122 www.niagaraswcd.com

DRAIN TILE BACKHOE SERVICE CULVERT PIPE **DUMP TRUCK SERVICE** 

#### MAWHINEY

TRENCHING AND TRUCKING INC. SPECIALIZING IN UNDERGROUND DRAINAGE LASER CONTROLLED MACHINE

5082 UPPER MOUNTAIN RD. LOCKPORT, NEW YORK 14094

AquaTech

Douglas Mawhiney PHONE (716) 434-7536

#### **Mobile Homes 4 Rent**

Country Estates Mobile Village, Inc. 2297 Hartland Road Gasport, New York 14067-9439 (716) 795-9106

Place Your Advertisement Here! Please contact Darcy at our office to purchase this space. (716) 434-4949 ext. 4

#### AquaTech Environmental, Inc.

WNY's Only Full Service Pond and Lake Management Firm

Since 1991 Over 3,000 Ponds and Lakes Managed

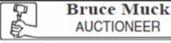
FREE ESTIMATES

Services Include:

- Aquatic Plant and Algae Control - Fish Stocking and Management - Water Quality Testing/Improvement - Aeration/Fountain Installation Bathymetric Mapping - Design Consultation

1/4 Acre and Larger Ponds Only Please

Contact Dave Adrian at 716-983-6480 or email dadrian@me.com WEB - www.pondandlakehelp.com



"Let's talk your treasures into tender"

Farm Home **Business Liquidations** 

6136 First St. Newfane, NY 14108

3490 Rt. 425 Wilson, NY 14172 (716) 751-9835

**NON-PROFIT** 

**U.S. POSTAGE** PΔID LOCKPORT, NY PERMIT No. 510

Sales-Service Call Karl: Parts-Rentals 716-622-7041

4060 Lake Ave(Rte 78N) Lockport 40+ Years of Professional Service NFESales.com - Sales@NFESales.com <sup>0</sup>

NIAGARA FRONTIER

EQUIPMENT SALES INC.



Office: 716-434-2000 NEW HOLLAND

Edward S. (Bubby) Pawlak II (716) 778-5499

## Hylech Concrele

CONCRETE CONSTRUCTION BULLDOZING - EXCAVATION - DUMP TRUCK SERVICE STONE SLINGER SERVICE - EROSION CONTROL - WASTE MANAGEMENT SYSTEMS





- ▶ DEC Certified Invasive/Nuisance Plant & Algae Control Solutions
- ►GPS Lake Mapping, Water Quality Testing Habitat Improvement
- ► Aerator & Fountain Sales, Service, Design and Installation
- ► Affordable Seasonal Service and DIY Programs
- ► Grass Carp, Game Fish and Forage Stocking

On line Store and information: www.smithcreekfishfarm.com

(585)322-7805 info@smithcreekfishfarm.com

Retail Store 5540 Rt. 362 Bliss, NY 14024 Smith

